
Artificial Intelligence at the Edge



Pete Beckman, Nicola Ferrier, Charlie Catlett, Rajesh Sankaran

Co-Director Northwestern University / Argonne Institute for Science and Engineering (NAISE)

Argonne National Laboratory, Northwestern University, University of Chicago




Outline

- Stumbling to the Edge
- A Waggle for Rough Edges
- At the Edge of Chicago
- Science on the Edge
- Cutting Edge Hardware
- Edgy Topics for R&D

Not Today, but find me if you are interested

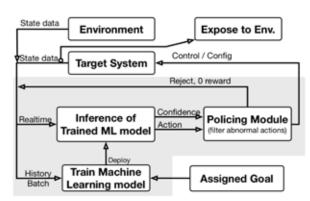






USA-DOE JP-MEXT

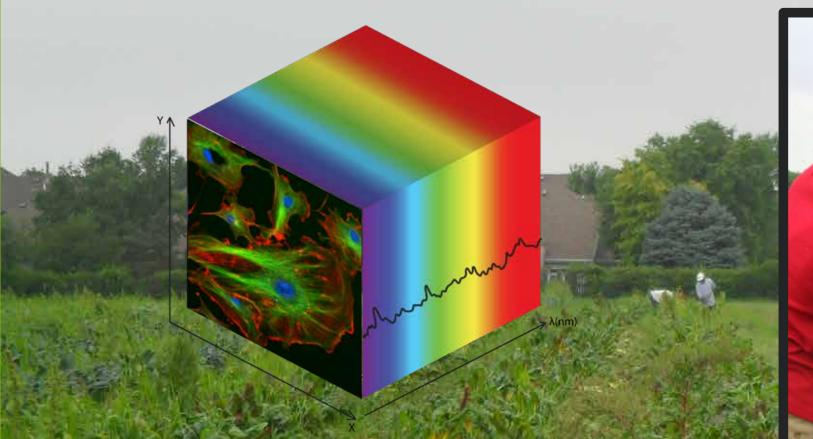
AMASE Smart HPC











Example: SPECIM Camera:
PFD VNIR with 768 bands
(2734 x 1312) x 768 x 2bytes = **5.1GB image**


1 sample every 5 min Twilight to twilight on June 21 = **1TB**

We need a parallel computer with each sensor!













2013 2014 2015





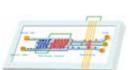


Sensors



Cameras





Microfluidic Sensors

Servos

Actuators



Dynamic adaptation

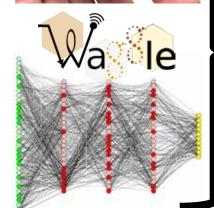


The Edge + Machine Learning **A Revolution**

Powerful Parallel Edge Computing

Edge computing and deep learning with feedback for continuous improvement





Artificial Intelligence

Semantic Output

Reduced, Compressed data

Deep Learning Inference

New inference (program code)

HPC/Cloud



Deep Learning **Training**



Facility

The Edge + Machine Learning **A Revolution**

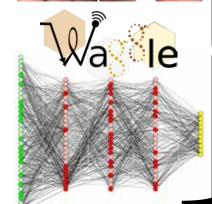




Edge computing and deep learning with feedback for continuous improvement







Semantic Output

Reduced, Compressed data

New inference (program code)

Actuators



adaptation

Artificial Intelligence Deep Learning Inference **HPC/Cloud**



Deep Learning **Training**



Why Live on the Edge?




- More data than bandwidth
 - Spallation neutron source, light source, HD Cameras, LIDAR, radar, hyperspectral imaging, grid micro-synchrophasors, etc.
- Latency is important
 - Quick local decision & actuation; adaptive sensing & control systems
- Privacy/Security requires short-lived data: process and discard
 - Compromised devices have no sensitive data to be revealed
- Resilience requires distributed processing, analysis, and control
 - Predictable service degradation, autonomy requires local (resilient) decision
- Quiet observation and energy efficiency
 - Vigilant sensors, transmit only essential observations, not big data streams





When a Computer + Linux is Not Enough...





Challenging Design Contradiction

- Experimental ML/GPU software fails often
 - Edge Devices are remotely deployed

```
panic - not syncing: VFS: Unable to mount root fs
                                Comm: swapper/0 Not tainted 3.10.0-229
                       80066eb7de0 fffffffff815fe71e ffffffff00000010
                      880066eb7d90 0000000084f1a4a1 0000000084f1a4a1
                 Call Trace:
                   <fffffffff81604eaa>1
                                        dump stack+0x19/0x1b
                                        panic+0xd8/0x1e7
                                        mount block root+0x2a1/0x2b0
                                        mount root+0x53/0x56
                                        prepare namespace+0x13c/0x174
                                        kernel init freeable+0x203/0x22a
                                          initcall blacklist+0xb0/0xb0
                                        kernel init+0xe/0xf0
                                        ret from fork+0x7c/0xb0
[20728464.998625]
                                          rest init+0x80/0x80
```

Smoothing Out The Rough Edges

A Pocket-Sized Controller for Edge Computing




- Borrowed BG/Q control system ideas
- Designed mini "rack controller"
 - Devices can be disconnected
 - Devices can be power cycled
- "Deep Space Probe" design
 - Heart beat signals to each device
 - Alternative boot image / safe mode
 - Current and voltage monitoring
 - Environmental monitoring
- Strict cybersecurity design



Waggle: Argonne's Edge Computing Platform

Bring Parallel Computing to the Edge

- Supports powerful, parallel computation at the edge
 - Computer vision and deep learning frameworks (Caffé, TensorFlow, OpenCV)
 - Supports edge-optimized & experimental computing
 - ML hardware, GPUs, neuromorphic, FPGAs, etc.
- Open Source, open interfaces
- Integrating advanced sensors easy, with plug-in architecture
- Robust remote system management subsystem
- Manufactured at local electronics company
 - ~5 years of development by team at Argonne National Laboratory



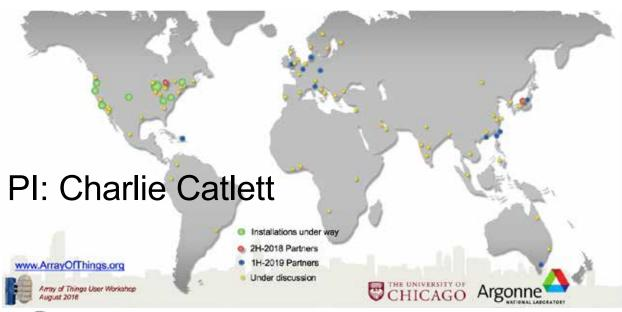




The *Array of Things* Project is Deploying Hundreds of Waggle-based Nodes in Cities

UChicago / National Science Foundation


- 500 nodes will be deployed in Chicago
- Pilot Cities: Denver (Panasonic), Seattle, Portland, Palo Alto,
 Detroit, Syracuse, Tokyo, Chapel Hill.
- 20+ other cities preparing for pilot projects
- Nodes have 2 cameras, one up, one down
- An instrument to understand urban issues





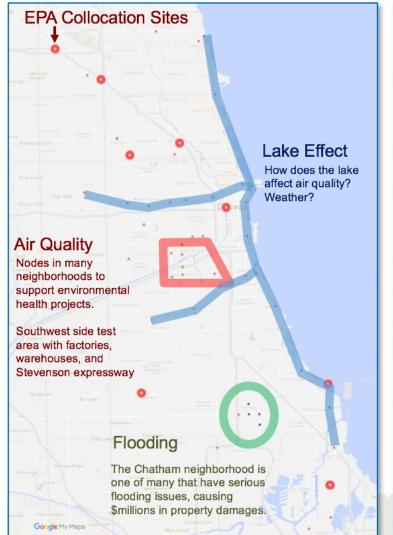


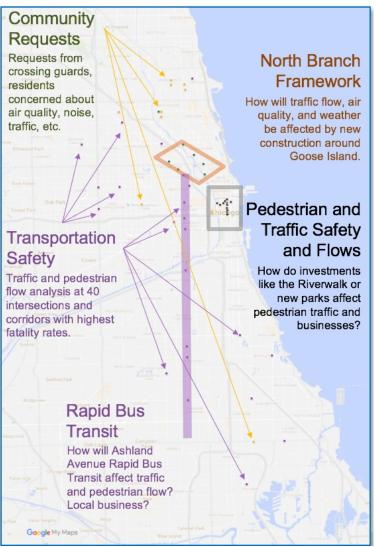
Array of Things Teardown





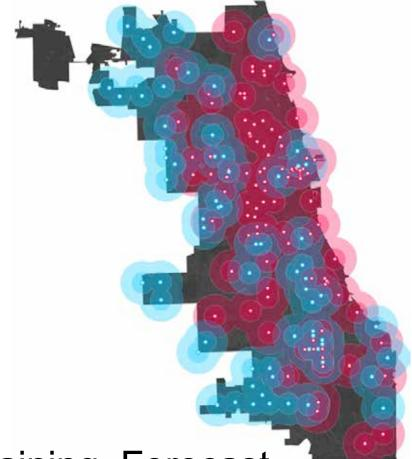






Initial 105 AoT node locations, showing that locations are selected in groups as part of specific science investigations

Current (red) and 60 of 100 additional planned (blue) AoT nodes. Both 1km and 2km buffers are shown, illustrating that even with 200 nodes over 95% of Chicago's residents will live within 2km of a node and over 75% will live within 1km.



• **HPC**: Training, Forecast,

Optimization, Observation

• Edge: Inference, Actuation,

Lightweight Learning





The Computing Continuum

IoT/Edge Fog HPC/Cloud

Size	Nano	Micro	Milli	Server	Fog	Campus	Facility
Example	Adafruit Trinket	Particle.io Boron	Array of Things	Linux Box	Co-located Blades	1000-node cluster	Datacenter
Memory	0.5K	256K	8GB	32GB	256G	32TB	16PB
Network	BLE	WiFi/LTE	WiFi/LTE	1 GigE	10GigE	40GigE	N*100GigE
Cost	\$5	\$30	\$600	\$3K	\$50K	\$2M	\$1000M

Count = 10^9 Size = 10^1











Count = 10^1 Size = 10^9



Transportation



Advanced computer vision to understand pedestrian movement, eventually to predict dangerous interactions with vehicles

Research Credits: Zeeshan Nadir (Purdue PhD Student @ ANL, 2017) Nicola Ferrier (ANL Scientist)



Mask r-CNN [He, 2017] trained on COCO dataset

Research Credits:

Yongho Kim, Seongha Park (Purdue PhD Students @ ANL, 2018)

Pete Beckman, Nicola Ferrier (ANL Scientists)



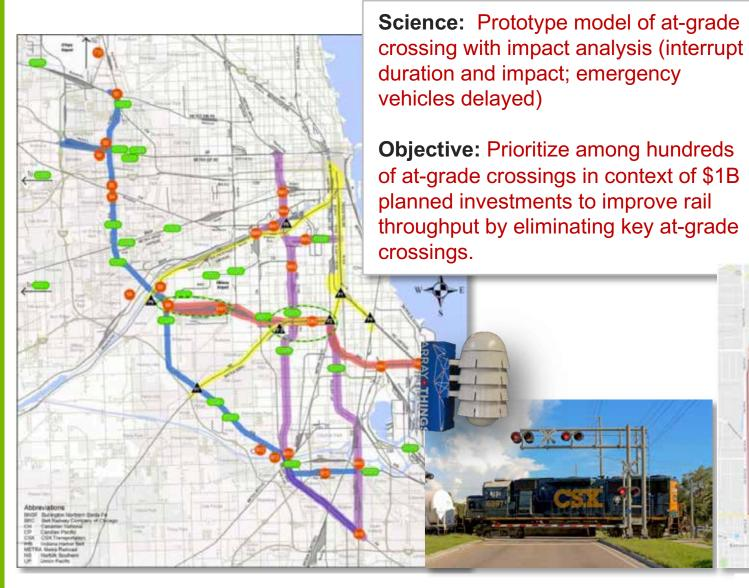


AoT Image from Lake Shore Drive
Pete Beckman beckman@anl.gov



Transportation

O'Hare Airport





Science: Predictive model for multimodal optimization and control, integrating edge-Al capabilities with traditional transportation data, coupled with HPC models and control systems.

Deployment: Integrate transportation measurements from AoT/Waggle (density, flow, vehicle mix, parking) with live traffic data and traffic model around O'Hare International Airport.

\$3.2m

Funding: EERE VTO

Rental

Partners: Argonne, Chicago DOT, Chicago Dept. of Aviation, Chicago Dept. of Innovation and Technology, Arity



Partners: Argonne, UChicago, Chicago Metropolitan Agency for Planning, Chicago DOT



Hydrology: Flooding

50 consecutive frames to flood water and segment image



not-water

water

Using advanced computer vision to detect surface flooding

Research Credits:

Ethan Trokie (Northwestern Undergrad Student @ ANL, 2017)

Vivien Rivera (Northwestern PhD Student, SCGSR 2018)

Nicola Ferrier (ANL Scientist)

Rajesh Sankaran (ANL Scientist)

Live HPC Flood Modeling and Prediction?







Work with Aaron Packman and William Miller (Northwestern University)

Cristina Negri Rajesh Sankaran, Nicola Ferrier (Argonne)
Waggle Nodes in Tuley Park, Chicago
Waggle Nodes in Tuley Park, Chicago

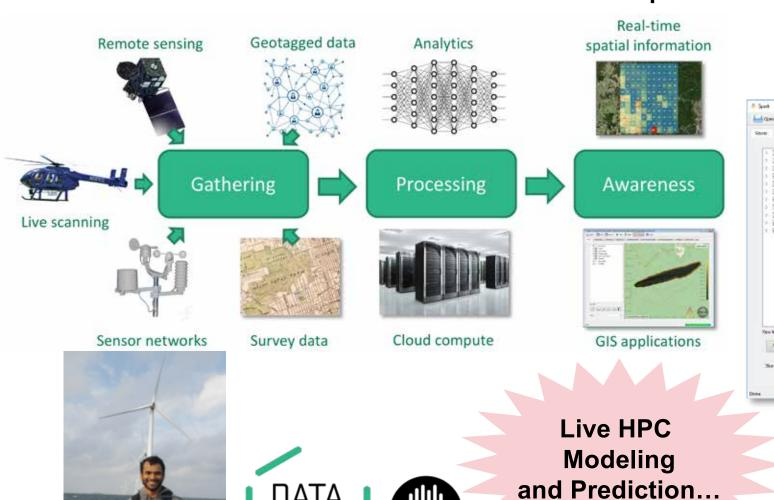


Lake Michigan

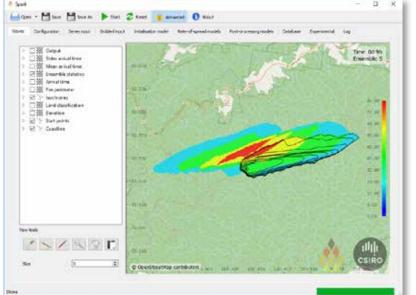


Disaster: Flood Fire

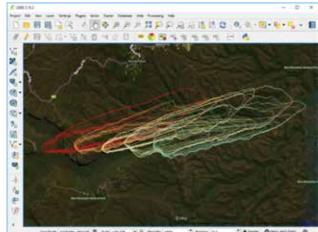
Partnership with CSIRO Australia (MOU, visiting postdoc)



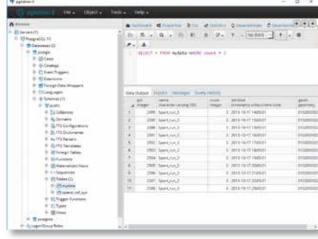
DATA



Impact analysis from ensemble wildfire simulations



GIS visualisation

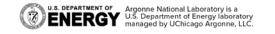


Integration with PostGIS database

Basis of D61 natural hazard applications:

- Wildfire and wildfire impact (Spark)
- Flood and coastal inundation (Swift)


Nikhil Garg





Earth Modeling: Ecosystem Response

Advanced sensors and computer vision to monitor pristine prairie



Research Credits:

Vivien Rivera (Northwestern Univ. PhD Student, 2018)

Aaron Packman, Bill Miller (Northwestern Univ. Professors)

Pete Beckman (ANL Scientist)



Original Auto Segmentation
Using advanced computer vision to monitor plants
Research Credits:

Renee Zha (Northwestern Undergrad Student @ ANL, 2017) Zeeshan Nadir (Purdue PhD Student @ ANL, 2017) Nicola Ferrier (ANL Scientist)



Chicago Botanic Garden Conservation Science Center



Undergrads Caeley and Jordan developed soil moisture sensor now deployed in Chicago






National Security


It's a Bird! It's a Plane! No... It's a Drone!

Advanced computer vision and machine learning to identify drones, birds, or fixed-wing aircraft.





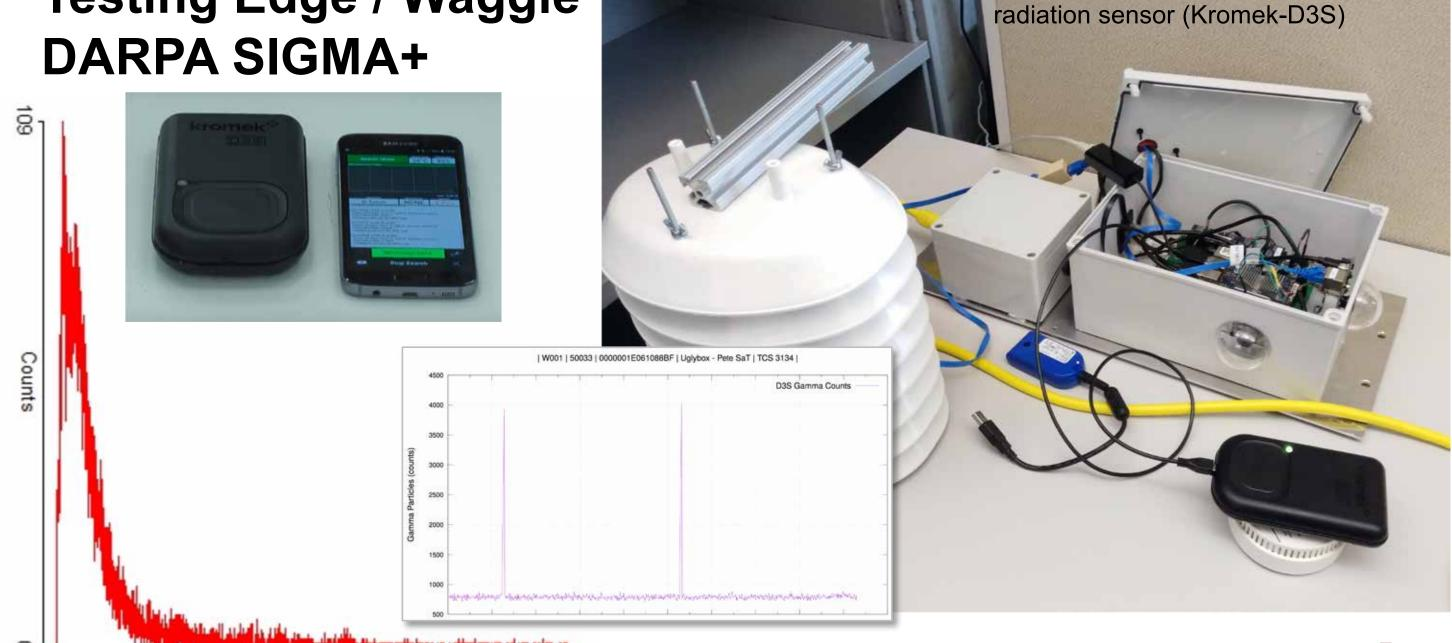
Research Credits: Sean Richardson (USAF visiting ANL) Adam Szymanski (ANL Scientist)





National Security

Testing Edge / Waggle



Benchtop integration of DARPA-funded

Energy: Power Grid



Task Order 3 Approval

ASCR Concurrence Received 9/1/2018; OE Concurrence Received 9/11/2018; SC-32 Concurrence Received 9/13/2018; Using Master CRADA without modification.

- Load Forecasting
- **Grid Stress**
- Air Quality

 μ PMU **GPS** Air Quality Sensors μ PMU **Monitor Waggle Core**

DOE **ARPA-E**



2926

IEEE TRANSACTIONS ON SMART GRID, VOL. 8, NO. 6, NOVEMBER 2017

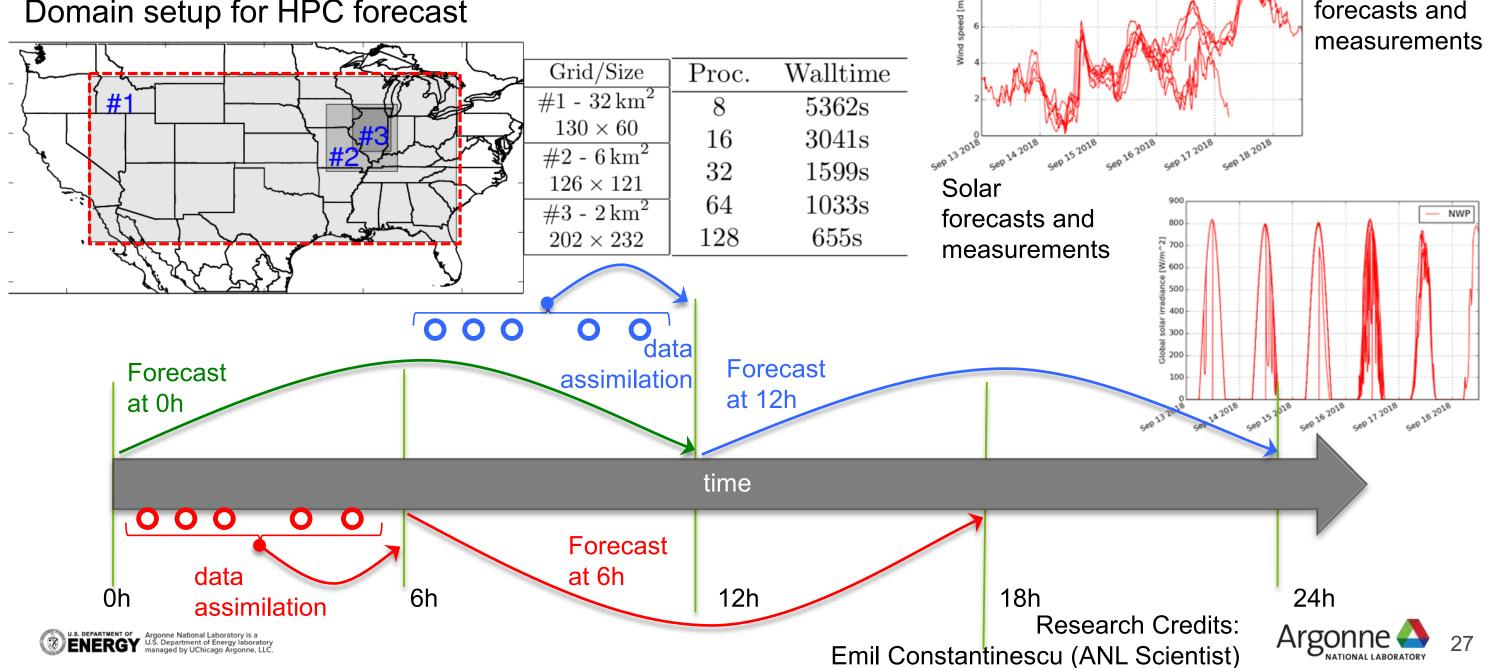
Precision Micro-Synchrophasors for Distribution Systems: A Summary of Applications

Alexandra von Meier, Member, IEEE, Emma Stewart, Senior Member, IEEE, Alex McEachern, Fellow, IEEE, Michael Andersen, Member, IEEE, and Laura Mehrmanesh



Computational Forecasting

Domain setup for HPC forecast



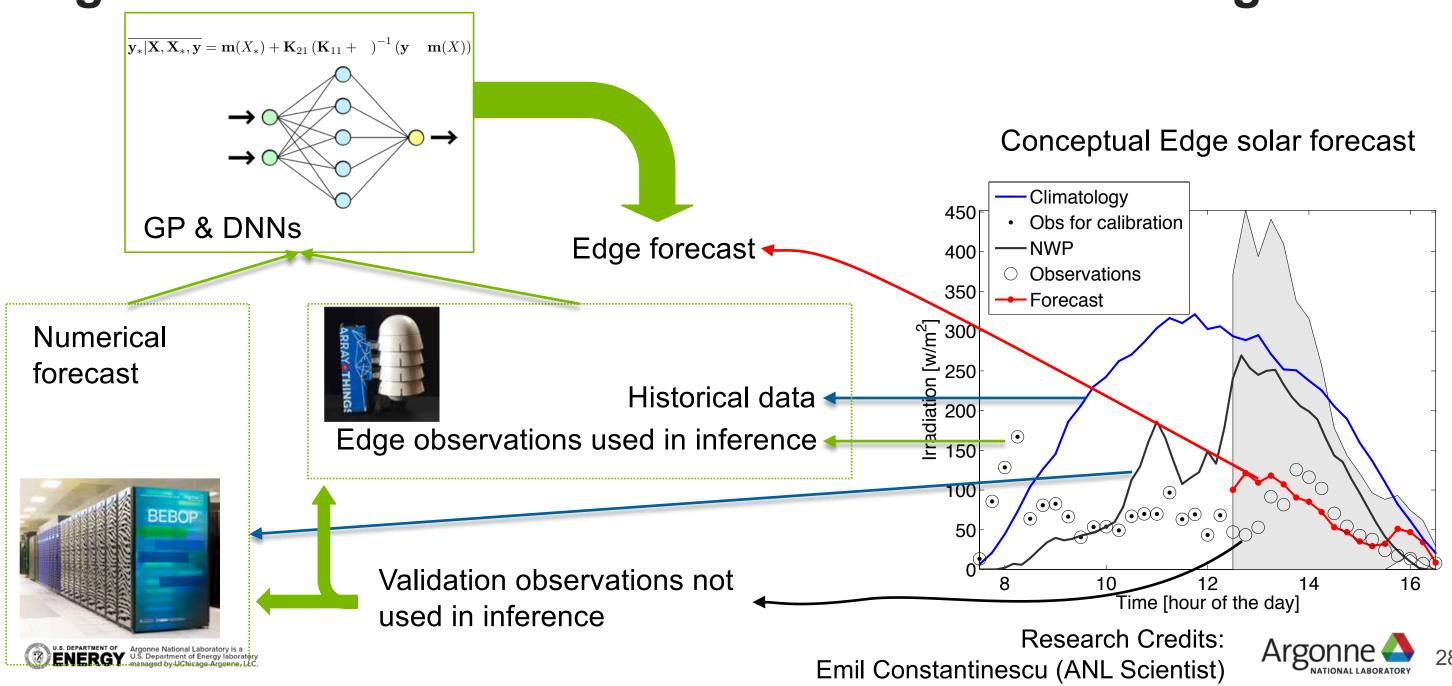
DC Forecast

Wind



Earth Systems: Wind & Solar

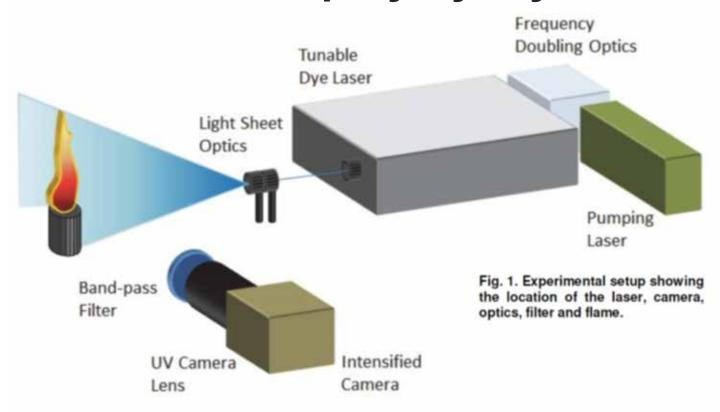
Edge to HPC: Live & Historical Data for Forecasting






Manufacturing

Flame Spray Pyrolysis



- Use data collected to date to develop ML/DL models
- Relate process parameters to output measures
- Optimize

Research Credits:
N. Ferrier, J.Libera & S. Chaudhuri
Materials Engineering Research Facility, ANL





LLZO transition





Atmospheric Science

Adaptive sampling of the atmosphere

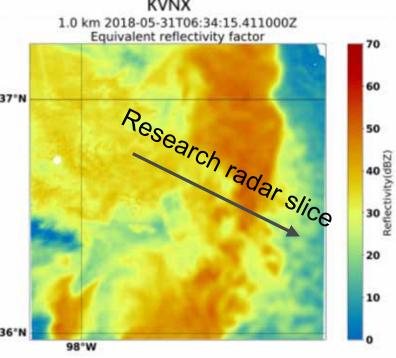
- Atmosphere sensing radars have a wide range of configurations.
- Ideal configuration depends on
 - Atmospheric scene:
 - hurricane, supercell, etc.
 - Phenomena of interest:
 - clouds, tornadoes, birds, bugs
- Al@Edge needed to identify scene
- Automated slicing and dicing to reconstruct spatial structure using machine learning.

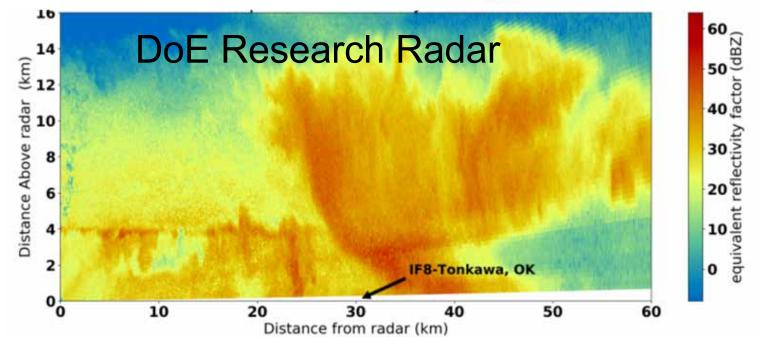
Research Credits: Scott Collis, EVS Division, ANL

New NSF Funding



Operational NOAA Radar







Facilities: Light Source

Data rates for APS-U will increase several orders of magnitude

Current Experiments:

Times vary: (from seconds to days/weeks)

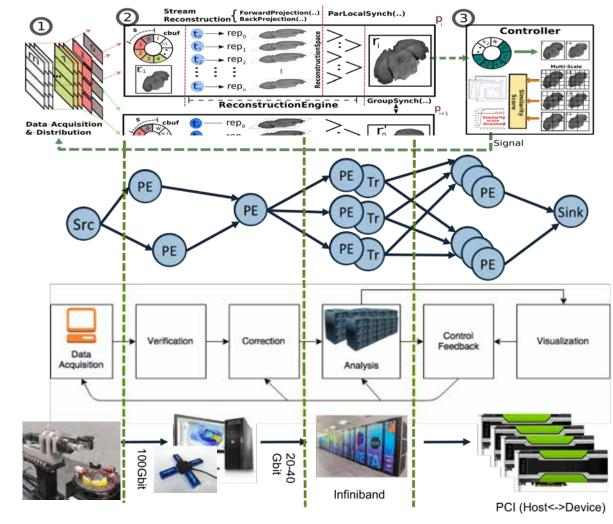
- Many experimental parameters need to be optimizes
- Data analysis happens after experiment is finalized

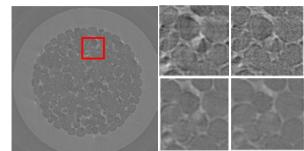
Data collection is in the dark

 Parameters are guessed (experience) and then optimized (repeated experiments)

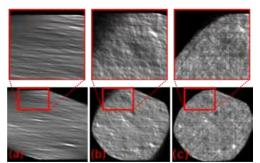
Edge Computing and Experimental Steering

- Improving the science and the efficiency of the experiments
- Real-time data analysis and feedback, data verification, correction, normalization, and configuration parameter optimizations





Imaging aluminum foam (dynamic features) sample. Data acquisition and analysis parameters have significant affect on quality of reconstructed feature.



Real-time reconstruction of a shale sample. The scanning pattern and voxel confidence 31 reconstruction agos hit year arony



Research Credits: Tekin Bicer, ANL

Investments in Al Hardware are Accelerating Change

At BOTH ends of continuum....





Missing: The programming framework for Edge-HPC Science

















Google
Edge TPU
July
2018

"Edge TPUs are designed to complement our Cloud TPU offering, so you can accelerate ML training in the cloud, then have lightning-fast ML inference at the edge. Your sensors become more than data collectors — they make local, real-time, intelligent decisions."

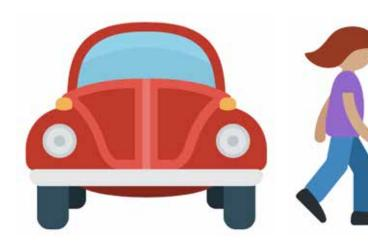
Are We Building a "Software Defined Instrument"?









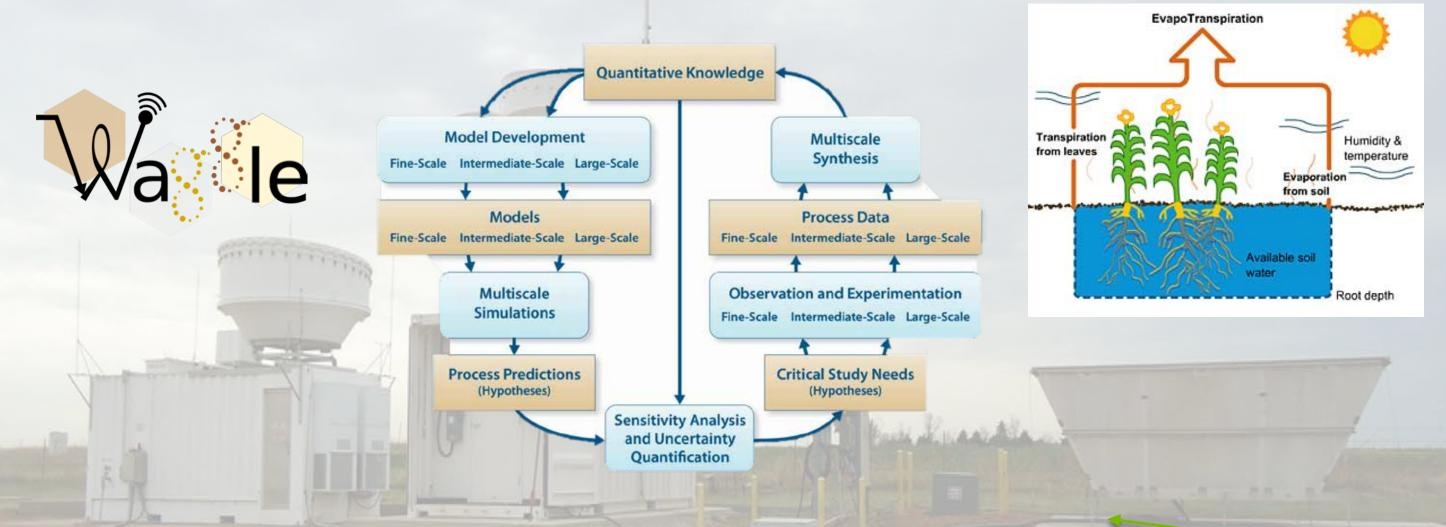






SGP – a multiscale, integrated computational-experimental testbed

and a blueprint for other parts of the world



Harnessing The Computing Continuum

Science-driven Problems



e.g.: "Predict urban response to rainfall, trigger intelligent reaction..."







Goal-oriented Annotations

Notional Example: trigger {flood_actuation, resident_warning} when {wx_prediction, sewer_model} implies (traffic_capacity < 70%) or (home_flooding > 5%)

Continuum Abstract Model & Runtime

Existing
Resources
& Services





Edgy Research: Edge-HPC

- Continually improving Edge-HPC Systems
 - Deep learning + lightweight training + continual improvement
 - Incremental model updates
 - Is Edge really a layer in the model?
- How will the OS/R and system software evolve for Edge-HPC?
 - Scheduling, security, resource management, streaming data
- Programming model & framework for Continuum Computing
- Optimized ML hardware for both Edge & HPC
- Theoretical foundations for failures and correctness of edge/training
- Dynamic resource management and adaptive inference priority
 - Al at the Edge is limited by power and computation just like HPC
- Fluid HPC to support complex and on-demand workflows on future exascale



Questions?













Please drop by for my SC18 Talk



http://www.wa8.gl



Thank You Funding:

- DOE EERE VTO
- Illinois DOT
- Exelon
- NSF
- CSIRO (in kind)
- DARPA (soon)
- ANL LDRD

http://arrayofthings.github.io